

an

Introduced By: Louise Miller

Proposed No.: 98-728

ORDINANCE NO. **13406**

AN ORDINANCE relating to the annexation of an area known as the Thomas Annexation Area to King County Water District No. 119 for the purpose of providing water service.

STATEMENT OF FACTS:

1. A notice of intention proposing the annexation of an area known as Thomas Annexation to King County Water District No. 119 was filed with the county council effective July 10, 1998.
2. King County Water District No. 119 has found the petition for annexation to be sufficient and has concurred with the proposed annexation in Resolution No. 343.
3. King County Water District No. 119 filed a Determination of Nonsignificance on the proposed annexation dated June 15, 1998.
4. The Utilities Technical Review Committee recommended county council approval of the proposed annexation on 8/12/98
5. The county council held a public hearing on the day of February 16th, 19 99 and has considered the criteria set forth in RCW 57.02.040.

BE IT ORDAINED BY THE COUNCIL OF KING COUNTY:

SECTION 1. The annexation by King County Water District No. 119 of the area known as the Thomas Annexation Area and described in Attachment A is approved. This proposed annexation is consistent with RCW 57.02.040.

1
2
3
4
5
6
7
8
9
10
11
12
13
14
15
16
17
18
19

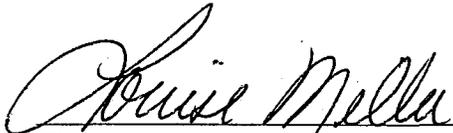
SECTION 2. King County Water District No. 119 is the appropriate entity to serve the area proposed to be annexed.

SECTION 3. Completion of this annexation does not constitute county approval or disapproval of any other permits, certifications or actions necessary to provide service to this annexation area.


INTRODUCED AND READ for the first time this 7th day of December, 1998.

PASSED by a vote of 11 to 0 this 16th day of February, 1999.

KING COUNTY COUNCIL
KING COUNTY, WASHINGTON


Chair

ATTEST:


Clerk of the Council

APPROVED this 25 day of Feb, 1999.


King County Executive

Attachments: A. Legal Description
 B. Map

13406

**Legal Description
For
Thomas Annexation Area**

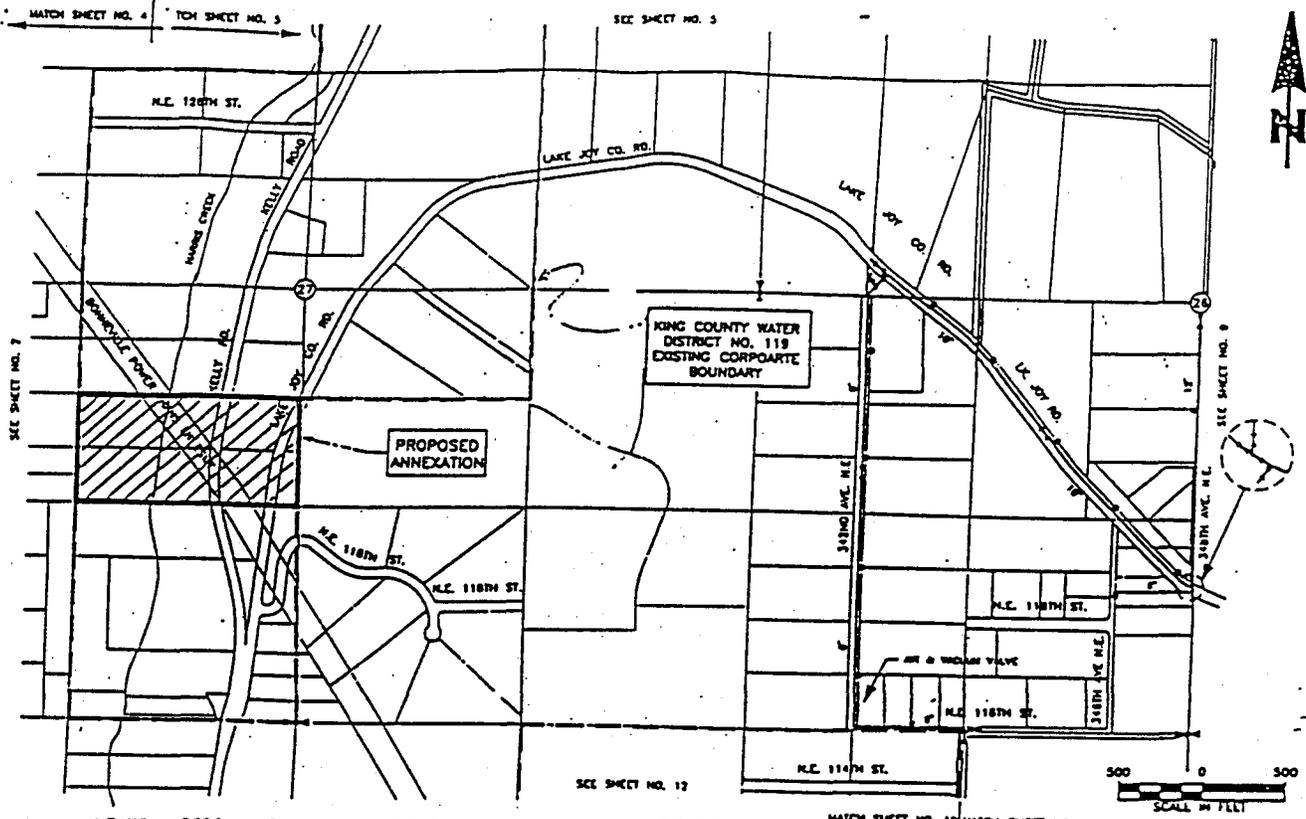
The following parcel of property in King county, Washington:

That portion of the South ½ of the Northeast 1/4 of the Southwest 1/4 of Section 27, Township 26 North, Range 7 East, W.M., in King County, subject to a transmission line easement.

FILE NO. 2030 - KING COUNTY WATER DISTRICT NO. 119 - THOMAS ANNEXATION

OK 8-14-98
TB

13406



FILE NO. 2030 - KING COUNTY WATER DISTRICT NO. 119 - THOMAS ANNEXATION

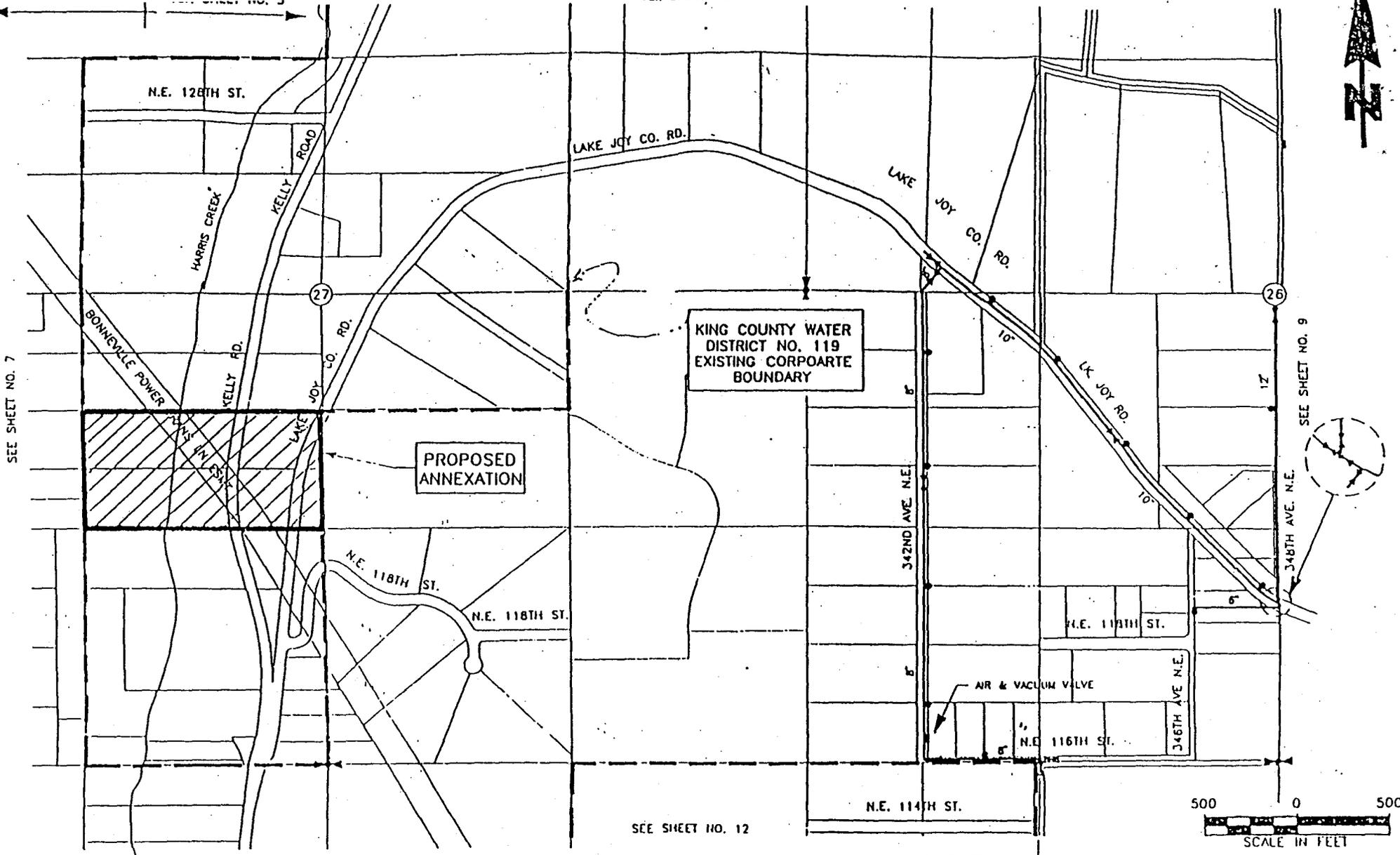
EXHIBIT 2

ANNEXATION TO: King County Water District No. 119 - Thomas
(file2030)

COUNCIL DISTRICT _____

KING COUNTY ORD. NO. _____

CITY ORD. NO. or DIST. RES. NO. _____

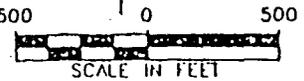


SEE SHEET NO. 7

SEE SHEET NO. 9

SEE SHEET NO. 12

MATCH SHEET NO. 12 MATCH SHEET NO. 13



FILE NO. 2030 - KING COUNTY WATER DISTRICT NO. 119 - THOMAS ANNEXATION


13406


EXHIBIT 2

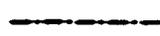
13406

NOTED BY LAW

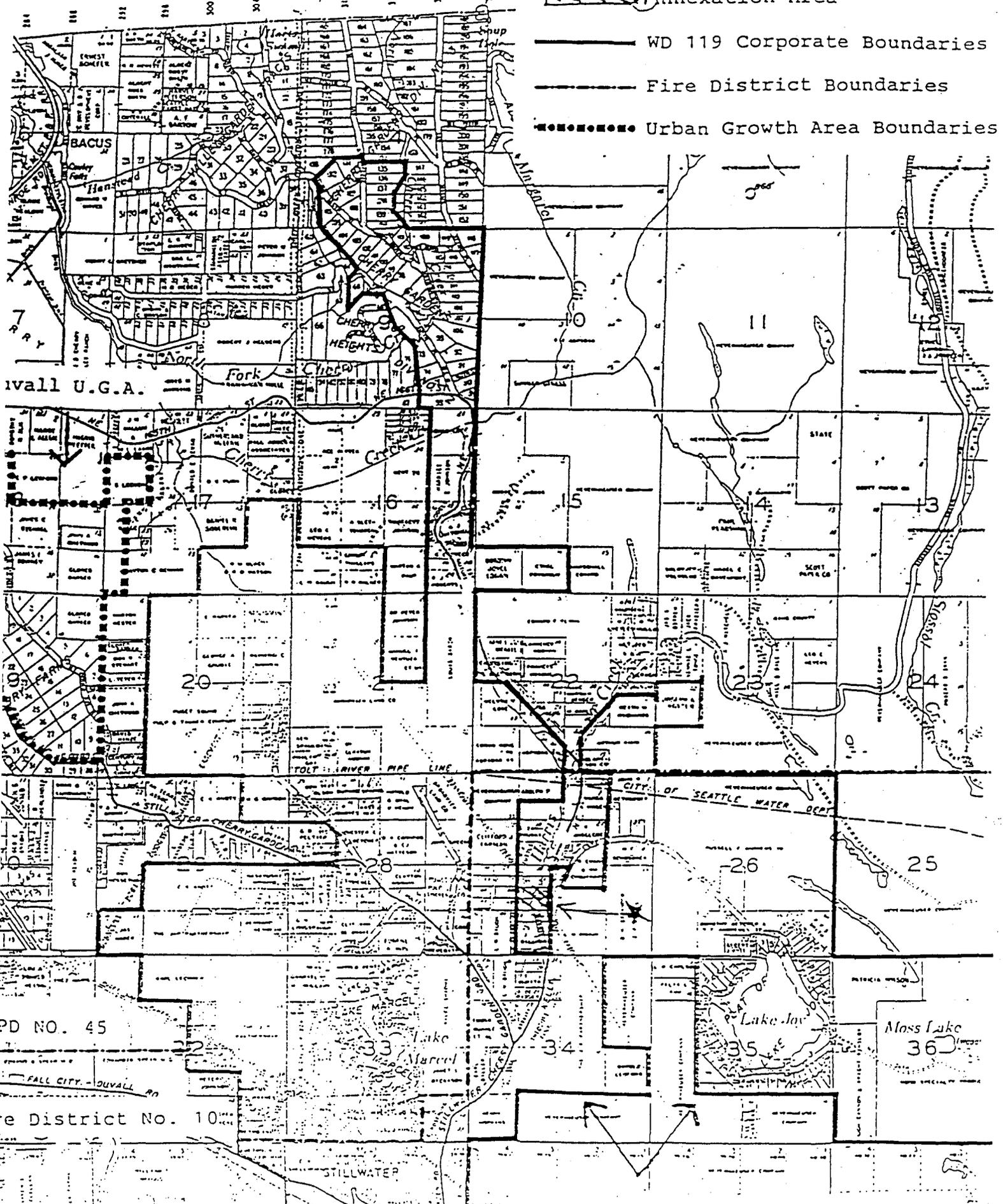
SCALE: 2 INCHES

 Annexation Area

 WD 119 Corporate Boundaries

 Fire District Boundaries

 Urban Growth Area Boundaries



Duval U.G.A.

PD NO. 45

Fire District No. 10

STILLWATER

Lake Jay

Moss Lake